Place & Economy Services

Finance Monitoring Report – October 2020

1. Summary

1.1 Finance

Previous Status	Category	Target	Current Status	Section Ref.
Red	Income and Expenditure	Balanced year end position	Red	2
Green	Capital Programme	Remain within overall resources	Green	3

2. Income and Expenditure

2.1 Overall Position

Forecast Variance – Outturn (Previous Month) £000	Directorate	Budget 2020/21 £000	Actual £000	Forecast Variance - Outturn (October) £000	Forecast Variance - Outturn (October) %
0	Executive Director	677	360	0	0
+2,189 Highways		22,996	10,304	+2,203	+10
-39	Passenger Transport	7,308	3,585	-52	-1
	Environmental & Commercial				
+1,122	Services	38,941	13,854	+1,128	+3
+1	Infrastructure & Growth	3,751	1,912	0	0
0	External Grants	-17,230	-5,420	0	0
3,272	Total	56,443	24,594	3,278	6

The service level budgetary control report for October 2020 can be found in appendix 1.

Further analysis of the results can be found in appendix 2.

2.1.2 Covid Pressures

Previous forecast £000	Pressure	Revised forecast £000
710	Waste additional costs	710
2,959	Parking Operations loss of income	3,232
152	Park & Ride loss of Income	92
464	Traffic Management loss of income	464
	Planning Fee loss of Income including	
91	archaeological income	211
46	Highways Asset Management loss of income	108
4,422	Total Expenditure	4,817

2.2 Significant Issues

Covid-19

As detailed in the table 2.1.2, there are significant pressures within the service relating to the Covid-19 virus. The majority of these are for the loss of income which is used to fund existing services. These pressures are being regularly monitored and assumptions have been made on the level of income which will be received this financial year.

Waste Private Finance Initiative (PFI) Contract

The tonnage of waste collected at the kerbside up to the end of September has increased due to the impact of COVID 19 which will result in increased treatment costs. The quantity of mixed dry recycling collected at the kerbside in quarters 1 and 2 was higher than originally forecast and will increase recycling credit payments to the city and district councils by £310,000 should this trend continue. Income from district and city councils trade waste collections is £400,000 lower than forecast due to reduced demand for trade waste services. The temporary closure of the Household Recycling Centres (HRCs) and restricted throughput due to social distancing measures since reopening, has resulted in less waste being collected than originally forecast which offsets some of the increase in kerbside collections. However this position may change over the coming months as residents continue to dispose of waste at the HRCs that was stored while the sites were closed. The additional measures required to implement social distancing at the re-opened HRCs have created an additional burden on the waste budget. Although COVID related impacts have created an additional pressure on the service budget of approximately £710,000 (largely for HRC operations) so far, this pressure will be partly offset by reduced contract costs and an overall reduction in total waste collected (if this trend continues) resulting in a forecast overspend of £972,000.

Street Lighting

A one off adjustment of £998k income is expected this year for prior year contract adjustments.

3. Balance Sheet

3.1 Reserves

A schedule of the Service's reserves can be found in <u>appendix 5</u>.

3.2 Capital Expenditure and Funding

The County Council has been allocated an additional £4.1m on top of the originally budgeted £6m from Department for Transport as part of the Pothole Grant Funding. Subject to approval from General Purposes Committee, the additional 2020/21 Highway maintenance allocation of £4.1m from Central Government will be spent on resurfacing schemes in accordance with the county council's approved asset management strategy. The additional funding has been built into the budgets for this report.

Expenditure

No significant issues to report this month.

Funding

Grant has been awarded for Emergency Active Travel Funding, mainly to fund pop-up cycle lanes. The first tranche of £467,742 is now factored into this report, this grant is to fund revenue as well as capital expenditure. The Government recently announced the Tranche 2 allocation which is £1.724m for Cambridgeshire and Peterborough. The Council is currently working with the Combined Authority to shape how this is allocated and spent and this will take account of the government's guidance on the process to follow. We are still awaiting details of the funding split but for this report have assumed the split is the same as the first tranche.

All other schemes are funded as presented in the 2020/21 Business Plan.

A detailed explanation of the position can be found in <u>appendix 6</u>.

Appendix 1 – Service Level Budgetary Control Report

Previous Forecast Outturn Variance		Budget 2020/21	Actual October 2020	Forecast Outturn	Forecast Variance
£000's		£000's	£000's	£000's	%
	Executive Director				
-0	Executive Director	677	360	0	0%
-0	Executive Director Total	677	360	0	0%
	Highways				
-0	Asst Dir - Highways	160	93	0	0%
97	Local Infrastructure Maintenance and Improvement	9,119	3,770	57	1%
58	Traffic Management	-185	-4	-37	-20%
-0	Road Safety	476	159	-2	0%
-1,086	Street Lighting	10,302	4,673	-1,078	-10%
6	Highways Asset Management	453	159	-77	-17%
2,959	Parking Enforcement	0	1,105	3,232	0%
-0	Winter Maintenance	2,664	235	-0	0%
156	Bus Operations including Park & Ride	7	115	107	1513%
2,189	Highways Total	22,996	10,304	2,203	10%
	Passenger Transport				
-124	Community Transport	2,645	1,520	-121	-5%
85	Concessionary Fares	4,663	2,065	70	1%
-39	Passenger Transport Total	7,308	3,585	-52	-1%
	Environmental & Commercial Services				
90	County Planning, Minerals & Waste	382	146	119	31%
68	Historic Environment	70	149	63	90%
5	Flood Risk Management	397	43	0	0%
0	Energy Projects Director	32	-424	-0	-1%
-12	Energy Programme Manager	115	90	-27	-23%
971	Waste Management	37,943	13,850	972	3%
1,122	Environmental & Commercial Services Total	38,941	13,854	1,128	3%
	Infrastructure & Growth				
0	Asst Dir - Infrastrucuture & Growth	162	94	-0	0%
0	Major Infrastructure Delivery	3,014	1,446	0	0%
0	Transport Strategy and Policy	34	80	-0	-1%
1	Growth & Development	541	354	-0	0%
0	Highways Development Management	0	-62	0	0%
1	Infrastructure & Growth Total	3,751	1,912	-0	0%
3,272	Total	73,673	30,015	3,278	4%

Appendix 2 – Commentary on Forecast Outturn Position

Number of budgets measured at service level that have an adverse/positive variance greater than 2% of annual budget or £100,000 whichever is greater.

Street Lighting

Current Budget for 2020/21	Actual	Outturn Forecast	Outturn Forecast
£'000	£'000	£'000	%
10,302	4,673	-1,078	-10

A one off adjustment of £998k income is expected this year for a prior year contract adjustment.

Parking Enforcement

Current Budget for 2020/21	Actual	Outturn Forecast	Outturn Forecast
£'000	£'000	£'000	%
0	1,105	+3,232	0

With restrictions around the Covid-19 virus, there is expected to be a significant shortfall in income especially for on street parking and bus lane enforcement. The assumptions behind this shortfall are continually being monitored.

Bus Operations including Park & Ride

Current Budget for 2020/21 £'000	Actual £'000	Outturn Forecast £'000	Outturn Forecast %
7	115	+107	+1,513

With restrictions around the Covid-19 virus, there is expected to be a significant shortfall in income for this service. The assumptions behind this shortfall are continually being monitored.

County Planning, Minerals & Waste

Current Budget for 2020/21	Actual	Outturn Forecast	Outturn Forecast
£'000	£'000	£'000	%
382	146	+119	+31

 382
 146
 +119
 +31

 With restrictions around the Covid-19 virus, there is expected to be a shortfall in income for this service. The assumptions behind this shortfall are continually being monitored.

Historic Environment

Current Budget for 2020/21	Actual	Outturn Forecast	Outturn Forecast
£'000	£'000	£'000	%
70	149	+63	+90

The Historic Environment team (HET) generates the majority of its operating costs from a variety of income sources. Some posts in the team are more focused to income generation than others, and some of these were redeployed due to the Covid-19 virus. HET's ability to generate income has been severely impacted by COVID.

Waste Management

Current Budget for 2020/21	Actual	Outturn Forecast	Outturn Forecast
£'000	£'000	£'000	%
37,943	13,850	+972	+3

The tonnage of waste collected at the kerbside up to the end of September has increased due to the impact of COVID 19 which will result in increased treatment costs. The quantity of mixed dry recycling collected at the kerbside in quarters 1 and 2 was higher than originally forecast and will increase recycling credit payments to the city and district councils by £310,000 should this trend continue. Income from district and city councils trade waste collections is £400,000 lower than forecast due to reduced demand for trade waste services. The temporary closure of the Household Recycling Centres (HRCs) and restricted throughput due to social distancing measures since reopening, has resulted in less waste being collected than originally forecast which offsets some of the increase in kerbside collections. However this position may change over the coming months as residents continue to dispose of waste at the HRCs that was stored while the sites were closed. The additional measures required to implement social distancing at the re-opened HRCs have created an additional burden on the waste budget. Although COVID related impacts have created an additional pressure on the service budget of approximately £710,000 (largely for HRC operations) so far, this pressure will be partly offset by reduced contract costs and an overall reduction in total waste collected (if this trend continues) resulting in a forecast overspend of £972.000.

Appendix 3 – Grant Income Analysis

The table below outlines the additional grant income, which is not built into base budgets.

Grant	Awarding Body	Expected Amount £'000
Grants as per Business Plan	Various	15,516
Emergency Active Travel – 1 st Tranche	Department for Transport (DfT)	374
Emergency Active Travel – 2nd Tranche (estimate)	Department for Transport (DfT)	1,340
Non-material grants (+/- £30k)	N/A	0
Total Grants 2020/21		17,230

Appendix 4 – Virements and Budget Reconciliation

Budgets and movements	£'000	Notes
Budget as per Business Plan	56,470	
Centralisation of postage budgets	-40	
Non-material virements (+/- £30k)	+13	
Current Budget 2020/21	56,443	

Appendix 5 – Reserve Schedule

Fund Description	Balance at 31st March 2020	Movement within Year	Balance at 31st October 2020	Yearend Forecast Balance	Notes
	£'000	£'000	£'000	£'000	
Other Earmarked Funds					
					Partnership
Deflectograph Consortium	32	0	32	30	accounts, not solely CCC
Highways Searches	27	0	27	0	
On Street Parking	1,944	0	1,944	0	
Streetworks Permit scheme	131	0	131	100	
Highways Commutted Sums	860	117	977	800	
Streetlighting - LED replacement	39	(0)	39	0	
Flood Risk funding	20	0	20	0	-
Real Time Passenger Information					
(RTPI)	216	0	216	150	Derteerebin
Waste - Recycle for Cambridge & Peterborough (RECAP)	14	0	14	0	Partnership accounts, not solely CCC
· · · · · · · · · · · · · · · · · · ·					Partnership
					accounts, not solely
Travel to Work	197	0	197	180	CCC
Steer- Travel Plan+	66	0	66	52	-
Waste reserve	984	0	984	0	-
Other earmarked reserves under £30k	138	(15)	123	0	
Sub total	4,669	102	4,771	1,312	
Capital Reserves				.,	
Government Grants - Local					Account used for all
Transport Plan	0	0	0	0	of P&E
Other Government Grants	370	0	370	0	
Other Capital Funding	4,654	7	4,661	0	
Sub total	5,024	7	5,031	0	
TOTAL	9,693	109	9,802	1,312	

Appendix 6 – Capital Expenditure and Funding

Capital Expenditure 2020/21

Total Scheme Revised Budget £'000	Original 2020/21 Budget as per BP £'000	Scheme	Revised Budget for 2020/21 £'000	Actual Spend (October) £'000	Forecast Spend - Outturn (October) £'000	Forecast Variance - Outturn (October) £'000
		Integrated Transport				
421	200	- Major Scheme Development & Delivery	421	37	421	(
1,158	882	- Local Infrastructure Improvements	1,158	499	1,161	3
0	0	Safety Schemes	0	0	0	(
500	500	- A1303 Swaffham Heath Road Crossroads	500	26	500	(
422	94	-Safety schemes under £500K	422	71	422	(
449	345	- Strategy and Scheme Development work	449	246	442	-7
		Delivering the Transport Strategy Aims				
2,501	1,243	- Highway schemes	2,501	234	2,501	
		- Cycling schemes				
200	0	- Fenstanton to Busway	200	11	183	-1
180	0	- Dry Drayton to NMU	152	6	152	
400	58	- Hardwick Path Widening	196	28	196	
930	0	- Bar Hill to Longstanton	60	8	60	
450	0	- Girton to Oakington	200	0	200	
16	0	- Arbury Road	12	0	12	
991	0	- Papworth to Cambourne	891	82	891	
678	0	- Wood Green to Godmanchester	678	14	678	
150	0	- Busway to Science Park	15	1	0	-1
79	45	- Other Cycling schemes	79	7	79	
23	23	- Air Quality Monitoring	23	18	23	
25,000	1,000	- A14	1,000	0	1,000	
0	0	Operating the Network Carriageway & Footway Maintenance incl Cycle Paths	0	0	0	
740	740	- Countywide Safety Fencing renewals	740	3	740	
1,590	1,590	- Countywide Retread programme	1,590	449	1,590	
500	500	- Countywide F'Way Slurry Seal programme	500	299	500	
3,696	3,696	- Countywide Surface Dressing programme	3,696	2,537	3,696	
992	992	- Countywide Prep patching for Surface - Dressing programme	992	125	992	
500	500	- B1093 Manea, Fifty Road Wisbech Road - Tipps End - Whittlesey, Ramsey Road Nr Pondersbridge	500	0	500	
695	695	Carriageway	695	0	695	
3,371	1,959	- Carriageway & Footway Maintenance schemes under £500k	3,371	1,287	3,415	4
140	140	Rights of Way	140	78	140	
		Bridge Strengthening				
437	437	- St Ives Flood Arches	437	1	437	
2,769	2,127	- Other	2,769	953	2,769	
1,736	850	Traffic Signal Replacement	1,736	420	1,731	-

		Smarter Travel Management - Int Highways				
200	200	Man Centre	200	78	200	0
165	165	Smarter Travel Management - Real Time Bus Information	165	44	165	0
		Highway Services				
0	0	£90m Highways Maintenance schemes	0	0	0	0
839	839	- B1050 Willingham, Shelford Rd Prov.	839	0	839	0
500	500	- B660 Holme, Long Drove C/way resurface/strengthen	500	1	500	0
900	900	- B1382 Prickwillow Pudney Hill Road Carriageway	900	0	900	0
550	550	- B198 Wisbech, Cromwell Road Carriageway	550	2	550 550	0
		- Highways Maintenance (£90m) schemes				-
80,627	1,511	under £500K Pothole grant funding	2,392	854	2,211	-181
500	500	- C198 Girton, Cambridge Road Carriageway	500	341	500	0
		- A1198 Caxton / Papworth Everard / Papworth				-
890	890	St Agnes / Hilton - A605 Elton (from Pboro Services to Elton)	890	488	890	0
800	800	Carriageway	800	0	800	0
3,000	3,000	- Additional Surface Treatments 2020/21	3,000	124	3,000	0
810	810	- Pothole funding schemes under £500K	810	-14	810	0
4,199	0	- Additional DfT Allocation (surface treatments)	4,199	0	4,199	0
146	0	Safer Roads Fund	10	54	54	44
		Environment & Commercial Services				
11,064	2,763	- Waste Infrastructure	150	43	150	0
680	0	- Northstowe Heritage Centre	596	74	596	0
1,000	146	- Energy Efficiency Fund	422	0	422	0
		Infrastructure & Growth Services				
9,116	0	- Huntingdon - West of Town Centre Link Road	4	10	10	6
49,000	0	- Ely Crossing	147	-1,503	147	0
149,791	0	- Guided Busway	6	24	13	7
0	0	- Cambridge Cycling Infrastructure	37	19	22	-15
1,975	0	- Fendon Road Roundabout	996	653	995	-1
350	0	- Ring Fort Path	265	20	265	0
1,200	0	- St Neots Northern Footway and Cycle Bridge	30	3	8	-22
4,850	0	- Chesterton - Abbey Bridge	2,490	436	2,490	0
33,500	3,020	- King's Dyke	10,400	4,076	9,063	-1,337
94	0	- Emergency Active Fund	427	158	425	-2
2,529	0	- Lancaster Way	2,307	835	2,328	21
1,000	0	- Scheme Development for Highways Initiatives	437	51	56	-381
150	0	- A14	0	175	0	0
22	0	- Other schemes	37	17	44	7
1,395	0	- Combined Authority Schemes	1,364	877	1,271	-93
11,682	0	- Wisbech Town Centre Access Study	3,641	479	3,641	0
280	0	- A505	280	187	104	-176
2,818	0	- Coldham's Lane Roundabout	406	104	406	0
	243	Capitalisation of Interest	243	0	243	0
428,336	35,453		66,563	16,150	64,443	-2,120
	-12,043	Capital Programme variations	-12,043	0	-9,923	2,120
	23,410	Total including Capital Programme variations	54,520	16,150	54,520	0

The increase between the original and revised budget is partly due to the carry forward of funding from 2019/20, this is due to the re-phasing of schemes, which were reported as underspending at the end of the 2019/20 financial year. The phasing of a number of schemes have been reviewed since the published business plan. This still needs to be agreed by the Service Committees and by General Purposes Committee. (GPC).

The Capital Programme Board have recommended that services include a variation budget to account for likely slippage in the capital programme, as it is sometimes difficult to allocate this to individual schemes in advance. As forecast underspends start to be reported, these are offset with a forecast outturn for the variation budget, leading to a balanced outturn overall up to the point when slippage exceeds this budget. The allocations for these negative budget adjustments have been calculated and shown against the slippage forecast to date.

Appendix 7 – Commentary on Capital expenditure

Impact of the Coronavirus pandemic

Revised Budget for 2020/21 £'000	Forecast Spend - Outturn (October) £'000	Forecast Variance (October) £'000	Variance Last Month (Sept) £'000	Movement £'000	Breakdown of Variance: Underspend/ Overspend £'000	Breakdown of Variance: Rephasing £'000			
Fendon Road	d Roundabout								
996	995	-1	-1	0	-1	0			
The project has experienced some significant challenges with underground utility equipment and has also been impacted by the Covid-19 pandemic. A specific report detailing how these issues and the budget now required to complete the project was presented to the Highways & Transport Committee on 7 th July. On 16th June 2020, Highways & Transport Committee approved the transfer of £304k from Cherry Hinton Road (in South Cambs S106 budget) to Fendon Road roundabout.									
Abbey Chest									
2,490	2,490	0			0	0			
one contract a	and the majority	y of costs have	e been charge	d to Chisholm	v-Chesterton Brid Trail budget. The rent financial year	e 2019/20			
The Chisholm Trail and Abbey Chesterton Bridge project has experienced a significant number of issues that are forecast to lead to time and cost increases. These include unanticipated delays and costs related to:									
 Access to land required to deliver the scheme Design and fabrication issues Ecology Third party agreements and approvals Protracted approval process with Network Rail to work in proximity of the railway 									

Further details of this are planned to be reported to the December Committee cycle.											
King's Dyke											
10,400	9,063	-1,337	-642	-695	0	-1,337					
onsite has be with surcharg bring forward Jones Bros a over the comi now being pla is now comple	en rapid Aug/S le now being p the profile to t re continuing c ing months. Ea aced. The const ete. The const	Sept in the grou laced. This rap his financial ye construction wo orthworks is on ractor has also ruction is due t	und improvement of progress has ear, over the or ork on site alon going at the wo o started work o o complete by	ent works at the s required bud iginal forecasti gside the desig estern end of the on the underpa December 202	ion July 2020. F e western end c lget planning ad ng. gn work which w he scheme with ass and the main 22. Small unders from the contra	of the scheme justments to vill continue surcharge n compound spend					
Scheme Dev	elopment for	Highways Init	iatives								
437	56	-381	-312	-69	0	-381					
An in-year underspend of -£0.381m is forecast. At the December Highways and Transport Committee, Members will be asked to prioritise and approve the next set of schemes to deliver, and whether to allocate more resource to the budget line. The forecast will then be updated accordingly.											

Capital Funding

Original 2020/21 Funding Allocation as per BP £'000	Source of Funding	Revised Funding for 2020/21 £'000	Forecast Spend - Outturn (October) £'000	Forecast Funding Variance - Outturn (October) £'000
18,781	Local Transport Plan	17,781	17,781	0
0	Other DfT Grant funding	10,626	10,624	-2
199	Other Grants	7,128	7,149	21
411	Developer Contributions	6,179	6,136	-43
12,798	Prudential Borrowing	11,221	10,691	-530
3,021	Other Contributions	13,385	11,819	-1,566
35,210		66,320	64,200	-2,120
-6,159	Capital Programme variations	-11,800	-9,680	2,120
	Total including Capital Programme			
29,051	variations	54,520	54,520	0

The increase between the original and revised budget is partly due to the carry forward of funding from 2019/20, this is due to the re-phasing of schemes, which were reported as underspending at

the end of the 2019/20 financial year. The phasing of a number of schemes have been reviewed since the published business plan.

Funding	Amount (£m)	Reason for Change
New funding (Specific Grant)	10.65	Funding not previously shown in the business plan – Wisbech access strategy – Combined Authority (£3.641m), A14 Cycling schemes – Highways England (£1.472m), Lancaster Way (£1.391m). Additional pothole funding (£4.1m)
Additional Funding / Revised Phasing (Section 106 & CIL)	4.89	Developer contributions to be used for a number of schemes. Chesterton Abbey Bridge (£2.025m), Fendon Road Roundabout (£0.740m), Ring Fort Path (£0.265m), Traffic Signal replacement (£0.575m), Lancaster Way (£1.138m)
Additional funding / Revised Phasing (Other Contributions)	11.00	Coldham's lane roundabout, reimbursement from the combined authority (£1.1m). Other combined authority funded schemes (£1.833m). Chesterton – Abbey Bridge (£0.414m). King's Dyke, revised phasing (£7.38m).
Additional Funding / Revised Phasing (Prudential borrowing)	3.36	Additional funding required for A14 contribution (£1.0m) Rephasing of Highways Maintenance funding.

RED – Not delivered within the target completion date (financial year)


AMBER – Highlighted concerns regarding delivery by completion date

GREEN – On target to be delivered by completion date

Update as at 05.11.2020

Cambridge City Works Programme

Local Member & Project Number	Parish/Town	Street	Works	RAG STATUS (Progress measured against 31/03/19 completion date)	Project Update and any Issues or Variance Explai
Carried Forward	from 2018/19				
Total Local High	way Improvement (LHI)_Schemes	27			
	Total Completed	26			
	Total Outstanding	1			
Cllr Linda Jones 30CPX02296	Petersfield	Great Northern Road	Civils - Zebra crossing	RED	Delayed until road adopted and becomes public high Covid-19 has delayed this process further as utility cor have currently stopped all adoptions.



lanation

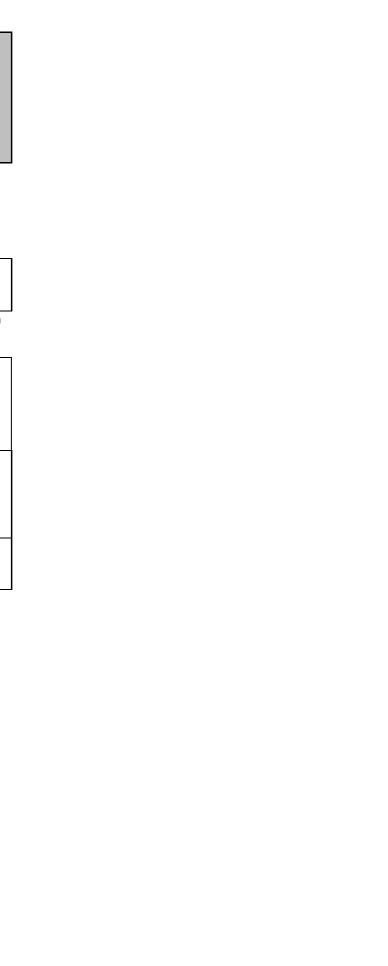
ighway. companies

Local Member & Project Number	Parish/Town	Street	Works	RAG STATUS (Progress measured against 31/03/21 completion date)	Project Update and any Issues or Variance Explanation
Current Schemes	s for 2020/21				
-	Total LHI Schemes	24			
	Total Completed	7			
	Total Outstanding	17			
Cllr Jones	Petersfield	Perowne St	Parking Restrictions - Install a no loading at any time ban up to the parking bays both sides of Perowne street.	GREEN	Design complete, Traffic Regulation Order consultation complete, submitted to contractor for pricing 25/09/2020.
Cllr Crawford	Cherry Hinton	Fulbourn Old Drift	Parking Restrictions - School keep clear at gate and single yellow restriction.	GREEN	Design complete, Traffic Regulation Order consultation complete, submitted to contractor for pricing 25/09/2020.
Cllr Jones	Petersfield	Various around ward	Street lights - Install 4 no new streetlights to provide additional lighting on footpaths.	GREEN	Design complete and agreed by applicant, submitted to street lighting contractor for pricing 22/09/2020.
Cllr Ashwood	Trumpington	Long Road	MVAS unit and warning signs near the school.	GREEN	Work Complete
Cllr Jones	Petersfield	Brooklands Avenue	Signs / Lines - Clearer signage along the route and lining to identify that it is a dual use footway.	GREEN	Work Complete
Cllr Scutt	Arbury	Cunningham Close	Civils - Birdsmouth / knee-rail fencing positioned behind existing concrete bollards, extending fully to the boundary of existing footways.	GREEN	Work Complete
Cllr Whitehead	Abbey	New Street	Raised Feature - Build out the kerbline to narrow the carriageway and afford better visibility for pedestrians. This will require the removal of two on road parking spaces. Construct a new flat top hump which will provide a flush surface, and remove the existing round-top hump.	GREEN	Designs approved by applicant. Proceeding to get scheme safety audited.
Cllr Scutt	Arbury	French's Road	Civils - New dropped kerbs to access path. Change path to Shared use (as currently footpath only). Widen path at Harvey Goodwin Ave exit to allow more usable width and look to relocate bins at Frenchs Rd end.	GREEN	Design currently with contractor for costing. Submitted 12/10/2020.
Cllr Whitehead	Abbey	Abbey Gardens	Parking restriction - Double yellows lines	GREEN	Design complete, Traffic Regulation Order consultation complete, submitted to contractor for pricing 25/09/2020.
Cllr Jones	Petersfield	Tenison Road	Civils - Installation of 5 wooden bollards along the stretch of Tenison Road.	GREEN	Work Complete
Cllr Scutt	Arbury	Thirleby Close	Parking restrictions - Double yellow lines through the cul-de-sac and junction with Harding Way (except for disabled bay in turning head)	GREEN	Design complete, Traffic Regulation Order consultation complete, objections to scheme received so being reviewed.
Cllr Whitehead	Abbey	Whitehill Road	MVAS unit and reinstate junction markings	GREEN	Work Complete

Cllr Manning	Chesterton	High Street	Civils - Raise the mini roundabout possibly using bolt down solution. Probably requires a patch under and resurfacing to tie into roundabout edge. Renew surrounding road markings.	GREEN	Site visit complete, design agreed 30/09/2020 and submitted for target costing 02/10/2020.
Cllr Kavanagh	Romsey	Rustat Road	Civils - Widen existing gates by 1m and repaint them to remove the graffiti. Reinstate block paving in new location. Look to improve footpaths for pedestrians on either side with resurfacing and new bollards as required.	GREEN	Design complete, applicant approved, submitted for costing on 18/05/2020. Costing has been discussed at LHI board to move forward.
Cllr Meschini	Kings Hedges	Cam Causeway	Parking restrictions - Install a verge parking ban between Nuffield Road and Laxton Way and double yellow lines on the western side of Cam Causeway at this location. This will not displace the parking but force the parking onto the carriageway only.	GREEN	Design complete, Traffic Regulation Order consultation complete, submitted to contractor for pricing 25/09/2020.
Cllr Taylor	Queen Edith	Wulfstan Way	Parking Restrictions - Double yellow lines for short section outside numbers 19 and 21 Wulfstan Way	GREEN	Design complete, Traffic Regulation Order consultation complete, submitted to contractor for pricing 25/09/2020.
Cllr Scutt	Arbury	Belmore Close	Parking restrictions - Double yellow lines through turning head	GREEN	Design complete, Traffic Regulation Order consultation complete, objections to scheme received so being reviewed.
Cllr Meschini	Kings Hedges	Northfield Avenue	Civils - Install a new informal crossing point north of mini roundabout, with new connecting footway either side and wooden bollards with reflective banding to highlight the location to drivers.	GREEN	Submitted for target costing 23/10/2020.
Cllr Meschini	Kings Hedges	Cam Causeway	Civils / Signs - Install dropped crossing and tactiles, with bollards either side to highlight new crossing point. Install playground warning signs on all approaches.	GREEN	Work Complete
Cllr Taylor	Queen Edith	Cavendish Avenue	Raised Features - Installation of speed cushions along Cavendish Avenue to reduce vehicle speeds.	AMBER	Site Visits / Initial Designs shared with applicant. Waiting on responses from City and County Cllr regarding scheme.
Cllr Crawford	Cherry Hinton	Church End	Parking restrictions - Double Yellow Lines.	GREEN	Design complete, Traffic Regulation Order consultation complete, submitted to contractor for pricing 25/09/2020.
Cllr Nethsinga	Newnham	Hedgerley Close and Conduit Road	Parking restrictions - Double Yellow Lines	GREEN	Design complete, Traffic Regulation Order consultation complete, objections to scheme received so being reviewed.
Cllr Richards	Castle	Mount Pleasant	MVAS unit.	GREEN	Work Complete
Clir Jones	Petersfield	Bateman Street	Raised Features - Replace the existing block paved speed cushions with rubberised bolt-down cushions, provide new lining, bollards, and cycle symbols along extent of scheme.	GREEN	Site Visits / Designs approved by applicant. Traffic Regulation Order advert date requested. Trying to tie in with Greater Cambridge Partnership closures in Newtown area.

Huntingdonshire Works Programme


Local Member & Project Number	Parish/Town	Street	Works	RAG STATUS (Progress measured against 31/03/19 completion date)	
Carried Forward		-			
Total Local High	way Improvement (LHI) Schemes	21			
	Total Completed	16			
	Total Outstanding	5			
Cllr Criswell	Pidley	B1040 High Street/ Oldhurst Road	Give Way feature	RED	Awaiting delegated decision 10/11/2020 prior to implementation. Order raised.
Cllr McGuire	Yaxley	Broadway	Zebra Crossing	RED	Civil works completed. Awaiting electrical connection and installation of road markings, expected delivery by end of November.
Cllr Bywater	Folkesworth & Washingley	Village Area	7.5t Weight Limit	RED	Delayed due to Parish Council discussions with housing association, agreement reached to reduce scope of scheme to facilitate delivery. Awaiting local residents and Parish Council to undertake works to their land boundaries prior to CCC implementing the scheme.
Cllr Gardener	Winwick	B660	30mph speed limit	RED	Delayed due to discussions with Parish. Plans agreed. Formal consultation finished on the 02/09/2020. Preparing information for target cost.
Cllr Rogers	Upwood & The Raveleys	Raveley Road	Give Way Feature Great Raveley	RED	Target Cost received but Parish Council unable to cover the increased cost. Further communication on way forward commenced.



Local Member & Project Number	Parish/Town	Street	Works	RAG STATUS (Progress measured against 31/03/21 completion date)	Project Update and any Issues or Variance Explanation
Current Schemes	s for 2020/21				
-	Fotal LHI Schemes	25			
	Total Completed	1			
	Total Outstanding	24			
Cllr Wilson	Huntingdon	Hinchingbrooke	Footway widening	AMBER	Delayed due to staff redeployment. Detailed design completed, target cost requested. Site clearance/ landscaping works programmed for 22/01/21.
Cllr Criswell	Woodhurst	Wheatsheaf Rd & Church Street	Provision of 40mph buffer zones	AMBER	Delayed due to staff redeployment. Plans approved by Parish Council. Notice of Intent to follow.
Cllr Wilson	Huntingdon	Buttsgrove Way near Thongsley School and Coneygear Park	Installation of pedestrian crossing	GREEN	Work complete
Cllr Bywater	Sawtry	Gidding Road	Installation of pedestrian crossing	GREEN	Site visit and prelim design undertaken. Parish Council agreed on draft plan. Speed survey data received, preparing to submit for road safety audit.
Cllr West	Great Paxton	High Street	Priority narrowing's	GREEN	Officer in charge to meet with Parish Council w/c 2nd November.
Cllr Wilson	Hemingford Abbots	Common Lane, High Street and Ride away	Proposed 20 mph and 30mph speed limits	AMBER	Delayed due to staff redeployment. Preliminary design completed. To be sent to Parish Council for approval.
Cllr Gardener	Catworth	Church Road	New footway leading up to the bus stop	AMBER	Delayed due to staff redeployment. Preliminary plans sent to Parish Council for their approval. Site meeting requested.
Cllr Gray	Stow Longa	Stow Road/ Spaldwick Road	Provision of 40mph buffer zones, gateway features and provision of MVAS	GREEN	Draft plans agreed by Parish Council. Traffic Regulation Order advertised on 12/08/2020. Received objection which has now resolved. Preparing information for target cost.
Cllr Bywater	Elton	Overend	Proposed road narrowing and provision of a speed hump	GREEN	Preparing information for target cost. Site meeting with Contractor scheduled for w/c 2nd November
Cllr Tuplin	Kings Ripton	Ramsey Rd	Provision of a Mobile Vehicle Activated Sign (MVAS)	GREEN	Memorandum of understanding and funding approval request sent to Parish Council. Mounting locations to be agreed with Parish Council. Equipment received. Site meeting with Parish Council requested.
Cllr Gardener	Ellington	Grafham Road & Thrapston Road	Provision of a Mobile Vehicle Activated Sign (MVAS) and mounting posts	GREEN	Memorandum of understanding and funding approval received from Parish Council. Equipment received. Site meeting with Parish Council took place. Parish Council seek permission form Balfour Beatty to install MVAS unit on existing lighting collumns.
Cllr Tuplin	Abbots Ripton	The main roads through and into the village	Heavy Commercial Vehicles (HCV) survey	AMBER	Survey companies identified and brief being prepared. Delay as Station Road is closed until February 2020, survey can only be undertaken once it reopens.
Cllr McGuire	Yaxley	New Road, Norman Cross	Waiting restrictions and parking restrictions	GREEN	Proposal agreed by the Parish Council. Works ordered and programmed for 06/11/2020.
Cllr Downs	Buckden	Mill Road	Provision of a Mobile Vehicle Activated Sign (MVAS). Improved lining and priority signage	GREEN	Mobile Vehicle Activated unit received. Further liaison with Parish Council on lining and signage.



Cllr Gardener	Winwick	B660, Old Weston Road	Provision of a Mobile Vehicle Activated Sign (MVAS)	GREEN	Memorandum of understanding and funding approval request sent to Parish Council. Signed agreement has not been returned yet.Equipment received. Mobile Vehicle Activated Sign locations to be accommodated with speed limit sign locations.
Cllr Gardener	Great Staughton	The Causeway	Speed limit reduction to 30 mph and provision of a Mobile Vehicle Activated Sign (MVAS)	GREEN	Design completed. Parish Council met and approved the plans on 17/09/2020. Policy & Regulation to request Notice of Intent prior to us requesting Target Cost.
Cllr Criswell	Colne	B1050 Somersham Road	Footway improvement	GREEN	Met with Parish Council and agreed on feasible scope. Provisional start date 9th November.
Cllr Bywater	Stilton	North Street, High Street and Church Street	Provision of a Mobile Vehicle Activated Sign (MVAS)	GREEN	Locations agreed with Parish Council. Parish to seek permission for mounting units on lighting column. Equipment receive and awaiting signed agreement.
Cllr Downes	Brampton	The Green, Brampton	Installation of pedestrian crossing	GREEN	Site visit took place. Preliminary plans to be undertaken.
Cllr Bates	Hilton	B1040 / Potton Road	Conduct a feasibility study	GREEN	Feasibility completed. However as scope of feasibility limited, we are liaising with Parish Council as further questions have been raised.
Cllr Rogers	Warboys	Ramsey Road	Provision of a Mobile Vehicle Activated Sign (MVAS) and 40 mph buffer zone	GREEN	Scope agreed with Parish Council. Traffic Regulation Order advertised on 12/08/2020. Preparing information for target cost.
Cllr Fuller	St Ives	Footpath crossing Erica Road	Provision of crossing point and installation of knee-rail fence	GREEN	Site visits carried out and detailed designs being undertaken.
Cllr Taylor	St Neots	Hawkesden Road, Priory Hill Road	Waiting restrictions	GREEN	Plans sent to Town Council and County Councillors mid September. Still awaiting response.
Cllr Bywater	Holme	B660 Station Rd and B660 Glatton Lane	Provision of 30 mph speed roundel on a red high friction surface (HFS)	GREEN	Works ordered and programmed for 10th November 2020.
Cllr Gardener	Great and Little Gidding	B660 egress from and ingress to the village	Provision of new warning signs and markings, installation of 40 mph buffer zones and village gateway features	GREEN	Design approved by Parish Council. Traffic Regulation Order advertised on 12/08/2020. Preparing information to request target cost.

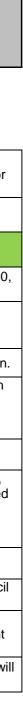


Fenland Works Programme

Local Member & Project Number	Parish/Town	Street	Works	RAG STATUS (Progress measured against 31/03/20 completion date)	Project Update and any Issues or Variance Explanation
Carried Forward	from 2019/20				
	Total LHI Schemes	14			
	Total Completed	13			
	Total Outstanding	1			
Cllr Connor / Cllr Costello	Pondersbridge	B1040 (Ramsey Road, Herne Road) & Oilmills Road	Traffic calming	RED	Works completed on site, but road safety audit has highlighted some required remedial action, meeting with Councillor to discuss on 10/11/2020
Local Member & Project Number	Parish/Town	Street	Works	RAG STATUS (Progress measured against 31/03/21 completion date)	Project Update and any Issues or Variance Explanation
Current Schemes	s for 2020/21	·			
	Total LHI Schemes Total Completed Total Outstanding	10 2 8			
Cllr Gowing	Fenland Road Safety Campaign	Honey Farm Bends - Sixteen Foot	Installation of safety barriers	GREEN	Vehicle restraint assessment completed, detailed design underway, road safety audit undertaken and in review
Cllr King	Tydd St Giles	Black Dike	Bridleway bridge repairs	GREEN	Works complete
Cllr Tierney	Wisbech	South Brink	Traffic Calming	AMBER	Engineer was re-deployed as part of Covid-19 response. Initial design undertaken, sent to applicant for comments before progressing further
Cllr Hay	Chatteris	Wenny Road	Speed reduction measures	GREEN	Works complete
Cllr King	Parson Drove	Sealeys Lane	New Footway	GREEN	Design completed and now agreed with applicant, order to be raised for the works shortly
Cllr Connor	Benwick	Doddington Road	Mobile Vehicle Activated Sign	AMBER	In detailed design, site visit with parish undertaken, delayed due to works on active travel schemes. Unit ordered and received at depot, additional design works being undertaken.
Cllr King	Gorefield	High Road	Footway resurfacing	GREEN	Works order raised with Skanska (Oct 2020), awaiting programme details.
Cllr King	Leverington	Sutton Road/Leverington Common	Speed limit reduction	AMBER	Engineer was re-deployed as part of Covid-19 response. In preliminary design, initial site visit undertaken and discussions had with applicant.
	Doddington	High Street	Footway improvements	GREEN	Works order raised with Skanska (Oct 2020), works programmed for Nov 20.
Cllr Connor					

East Works Programme

Local Member & Project Number	Parish/Town	Street	Works	RAG STATUS (Progress measured against 31/03/21 completion date)	Project Update and any Issues or Variance Explanation	
Current Schemes	s for 2020/21					
	Total LHI Schemes	13				
	Total Completed	1				
	Total Outstanding	12				
Cllr Schumann	Reach	Fair Green	Vehicle length restriction	Vehicle length restriction GREEN		
Cllr Goldsack	Viva Arts & Community Group	Spencer Drove	Carriageway widening / reconstruction	GREEN	Skanska to design and deliver, due to previous engagement with applicant.	
Cllr Dupre	Sutton	B1381	Mobile Vehicle Activated Sign	GREEN	Works complete	
Cllr Hunt	Haddenham	Hill Row	Mobile Vehicle Activated Sign AMBER		In detailed design, met parish on site mid June 2020, delayed due to work on active travel schemes	
Cllr David Ambrose Smith	Littleport	Ten Mile Bank	Signing & Lining	GREEN	Detailed design completed, revised target cost received, applicant have approved design, works order will be raised shortly.	
Cllr Hunt	Wilburton	High Street	Reduce vehicle speeds	GREEN	Design undertaken and with applicant for discussion.	
Cllr Bailey	Ely	Beresford Road	Zebra Crossing	GREEN	Design agreed with applicant, lighting design is with Balfour Beatty, further actions include road safety audit, advertising of parking restrictions and zebra crossing marking.	
Cllr Shuter	Brinkley	Carlton Road	Buffer zone, speed cushions	GREEN	In detailed design, site visit undertaken awaiting information from speed measuring device	
Cllr Schumann	Chippenham	High Street	Mobile Vehicle Activated Sign	AMBER	Unit type agreed and ordered, site visit undertaken, locations discussed, now in detailed design, delayed due to work on active travel schemes. Units orders and received, further works required to accommodate units on site.	
Cllr Shuter	Westley Waterless	Brinkley Road	Traffic calming	GREEN	In detailed design, site visit undertaken and discussions ongoing with applicant	
Cllr Dupre	Witchford	Main Street	Footway widening	GREEN	In preliminary design, discussion with Parish Council required before commencing detailed design	
Cllr Schumann	Snailwell	The Street	New Footway	GREEN	In detailed design, information sent to applicant for agreement, some clarification sought from applicant to be discussed at parish meeting end of Oct 2020.	
Cllr Shuter	Lode	Lode Road	Mobile Vehicle Activated Sign	GREEN	Unit has arrived at the depot, delivery to applicant will take place beginning of Nov 2020.	



South Cambridgeshire Works Programme

Local Member & Parish/Town Project Number		Street	Works	RAG STATUS (Progress measured against 31/03/19 completion date)	Project Update and any Issues or Variance Explanation
Carried Forward	from 2019/20				
·	Total LHI Schemes	17			
	Total Completed	16			
	Total Outstanding	1			
Clir Howell	Cambourne Parish Council	Eastgate	Zebra Crossing	RED	Delayed until road adopted and becomes public highway. Covid-19 has delayed the adoption proces further. Waiting on update from development management.


Local Member & Parish/Town Street Project Number		Works	RAG STATUS (Progress measured against 31/03/21 completion date)	Project Update and any Issues or Variance Explanation	
Current Schemes	s for 2020/21				
	Total LHI Schemes	18			
	Total Completed	9			
	Total Outstanding	9			
Cllr Batchelor	Bartlow	Three buffer zones on Linton Road, Camps Road and Ashdon Road Bartlow with gates to emphasise the speed limit.	Speed Limit - Three buffer zones on Linton Road, Camps Road and Ashton Road with gates to emphasise the speed limit.	GREEN	Design agreed. Consultation complete and order now raised, revised installation date to be confirmed by contractor in November.
Cllr Van Den Ven	Litlington	Bassingbourn Road	Speed Limit / Civils - New 50mph speed limit and footpath maintenance works.	GREEN	Speed limit works order installed, waiting on cost fron contractor for footpath work. Parish Council aware.
Clir Bradman	Fen Ditton	Village wide	MVAS	GREEN	Work complete
Cllr McDonald	Ickleton	Butchers Hill	Lining - Re-line existing edge line to help delineate between vehicular movements and pedestrian movements. Patch parts of the existing informal footway section to ensure pedestrians.	GREEN	Work complete

ess

ow v

om

Cllr Harford	Girton	Various central locations within village	Raised Features / Speed Limit - Install 20mph zone on extents previously identified. Allow for additional 2 sets of speed cushions to be installed in the large gaps between existing calming features. Additionally Parish would like an MVAS with possible mounting locations to be determined later probably on existing street furniture.	GREEN	Site visit complete, design approved by Parish Counc and County Cllr, Traffic Regulation Order currently being advertised to end of October.	
Cllr Kindersley	Arrington	A1198 Arrington village within 40mph and 30mph speed limits	MVAS unit and mounting posts.	GREEN	Work complete	
Cllr Jenkins	Histon & Impington	Village wide - Impington Lane, The Coppice, New Road, Milton Road, New School Road, rear of Manor Park	Civils - Various footway works - either utilising overlay or inlay technique depending on the state of the specific path.	GREEN	Site visit and design complete, submitted for pricing 25/08/2020, queries in costs from contractor 17/09/2020 and they are now revisiting.	
Cllr Bradman	Horningsea	Village Wide	Signs / lines - new warning signs in village near bend of 40 mph buffer zones on both approaches plus relevant road markings.	GREEN	Work complete	
Cllr Batchelor	Carlton	Church Road	Speed Limit - Install 40mph through Carlton Green ONLY.	GREEN	Work complete	
Cllr Harford	Dry Drayton	Various locations around village	Flashing wig-wags and MVAS unit.	GREEN	Design approved by Parish Council. Order raised for work, revised installation date to be confirmed by contractor in November	
Cllr Kindersley	Wimpole & Orwell	Junctions at Fishers Lane and Hurdleditch Road (Orwell) Junction at Old Wimpole Road (Wimpole)	Signs / Lines - New signs to warn of junctions, red anti-skid to further highlight this, and new road markings as required to improve driver safety.	GREEN	Design approved by Parish Council. Order raised for work, expected delivery mid-November, to tie in with Orwell footpath resurfacing works from 26/10/2020.	
Cllr Batchelor	Balsham	Dolls Close, West Wickham Road, West Wratting Road, High Street, Cambridge Road and Linton Road.	MVAS unit.	GREEN	Work complete	
Cllr Howell	Bourn	Broadway	Civils - Priority give way feature.	GREEN	Site visit complete, design complete, submitted for raod safety audit and awaiting outcome.	
Cllr Nieto	Hardwick	Cambridge Road	Civils - Installation of priority give way build outs along Cambridge Rd.	GREEN	Site visit complete, now being designed for submission to Parish Council.	
Cllr Smith	Swavesey	Boxworth End	Civils - Footpath maintenance	GREEN	Site visit complete, design complete, order raised 29/10/2020 awaiting programme date	
Cllr Batchelor	Horseheath	West Wickham Road	Signs / lines - Gateway treatment and highlighting existing 30mph limit further	GREEN	Work complete	
Cllr Batchelor	West Wickham	Streetly End	Signs / Lines - New lining and signs at village entrances to highlight vehicles are entering 30mph limit.	GREEN	Work complete	
Cllr Hickford	Harston	Cambridge Road	Civils - Island repair and maintenance	GREEN	Work complete	



Trees

Countrywide Summary - Highway Service

Update as at 05.11.2020

Total to date Countywide (starting 1 January 2017)

Removed	185
Planted	2903

	City	South	East	Fenland	Hunts	Total Countywide
Removed 1st January 2017 to 31st March 2019	10	30	8	4	35	87
Planted 1st January 2017 to 31st March 2019	3	1	2752	0	0	2756
Removed 2019/2020	1	14	62	1	16	94
Planted 2019/2020	0	63	32	8	31	134
This financial year summary;						

 Removed 2020/2021
 1
 1
 0
 0
 2
 4

 Planted 2020/2021
 1
 3
 9
 0
 0
 13

Comparison to previous month;

Sep-20	Removed	Planted	
City	0	0	
South	0	2	
East	0	7	
Fenland	0	0	
Hunts	0	0	
	0	9	

Oct-20	Removed	Planted
City	0	0
South	0	0
East	0	0
Fenland	0	0
Hunts	0	0
	0	0

Please Note: This data comprises of only trees removed and replanted by Highways Maintenance and Highways Projects & Road Safety Teams (inc. LHIs) and Infrastructure and Growth. Whilst officers endeavour to replace trees in the same location they are removed, there are exceptions where alternative locations are selected, as per the county council policy. However trees are replanted in the same divisional area that they were removed.

2018 - 2678 new trees planted as Ely Bypass Scheme

Feb 2020 43 trees were removed in relation to the A1303 Road Safety Scheme in East

Feb 2020 25 trees countywide came down during the recent storms Ciara and Dennis (16 in East and 9 in Hunts)

Cambridge City Tree Works

Total Removed in Current Month	ОСТ	0
Total Planted in Current Month	ОСТ	0

Ward	Clir name	Location	Number of trees Remove d	Reason Removed	Cllr Informed	Number of trees Replaced in Area
Coleridge	Sandra Crawford	Coldhams Lane	6	Subsidence	Y	
Castle	Jocelynne Scutt	Frenchs Road	1	Obstruction	Y	
Castle	Claire Richards	Mitchams Corner	3	Obstruction	Y	
Newnham	Lucy Nethsingham	Skaters Meadow	1	Obstruction	Y	3
		Fendon Road	1	Major Scheme - Fendon Road Roundabout, replaces a tree removed previously in the year		1
			12			4

South Tree Works

Total Removed in Current Month	ОСТ	0
Total Planted in Current Month	ост	0

Parish	Cllr name	Location	Number of trees Removed	Reason Removed	Cllr Informed	Parish informed	Number of trees Replaced in Area
				Diseased /	Y	Y	
Comberton	Lina Nieto	Kentings	1	Dead			1
	Tim	Twentypence		Natural	2017-12-	2017-12-	
Cottenham	Wotherspoon	Road	2	Disaster	02	02	2
		Ickleton		Diseased /	2017-02-	2017-02-	
Duxford	Peter Topping	Road	1	Dead	02	02	1
	Roger			Diseased /	2017-12-	2017-12-	
Sawston	Hickford	Mill Lane	12	Dead	02	02	12
Little	Roger	Whittlesford			2018-10-	2018-10-	
Shelford	Hickford	Road	1	Obstruction	25	25	1

				Diseased /	2017-10-	2017-10-	
Longstowe	Mark Howell	High Street	1	Dead	10	10	1
				Diseased /	2018-10-	2018-10-	
Oakington	Peter Hudson	Queensway	3	Dead	25	25	3
	Roger	Resbury		Diseased /	2018-10-	2018-10-	
Sawston	Hickford	Close	1	Dead	25	25	1
	Susan van de			Diseased /	2018-10-	2018-10-	
Bassingbourn	Ven	North End	2	Dead	29	29	2
		Riddy Lane					
		(behind 3			2018-10-	2018-10-	
		Baldwins		Diseased /	29	29	
Bourn	Mark Howell	Close)	1	Dead			1
				Diseased /	2018-10-	2018-10-	
Grantchester	Lina Nieto	Barton Road	1	Dead	29	29	1
Histon	David Jenkins	Parlour Close	1	Damaged	2017-12-	2017-12-	
	David Schkins		-		02	02	1
		Thornton		Diseased /	2018-10-	2018-10-	
Girton	Lynda Harford	Close	1	Dead	25	25	1
					2018-10-	2018-10-	
Grantchester	Lina Nieto	Mill Way	1	Subsidence	29	29	1
Little		O/s 89 High			2018-06-	2018-06-	
Wilbraham	John Williams	Street	1	Obstruction	01	01	1
	Anna	Clayhithe		Diseased /	2019-03-	2019-03-	
Waterbeach	Bradnam	Road	1	Dead	11	11	1
		Riddy Lane					
_		(Church St)		Diseased /	2019-11-	2019-11-	
Bourn	Mark Howell	corner	4	Dead	04	04	4
				Diseased /	2019-11-	2019-11-	
Hardwick	Lina Nieto	St Neots Rd	8	Dead	04	04	8
		Course of the			2020.02	2020.02	21
Comportor	Lina Nicto	Swaynes	1	Obstruction	2020-02- 27	2020-02- 27	
Comberton	Lina Nieto	Lane	1	Obstruction			
Girton	Lynda Harford	Cambridge Road	1	Diseased / Dead	2020-04- 30	2020-04- 20	1
		Nudu	L	Deau	2020-09-	2020-09-	1
Foxton					2020-09-	2020-09-	2
					25	25	2
			45				67

East Tree Works

Total Removed in Current Month	ОСТ	0
Total Planted in Current Month	ОСТ	0

Parish	Cllr name	Location	Number of trees Removed	Reason Removed	Cllr Informed	Parish informed	Number of trees Replaced in Area
	Anna			Diseased /	2017-09-		
Ely	Bailey	The Gallery	1	Dead	01	2017-09-01	1
	David						
	Ambrose	Queens		Diseased /	2017-03-		
Littleport	Smith	Road no.5	1	Dead	24	2017-03-24	1
	Anna			Diseased /	2017-09-		
Ely	Bailey	Angel Drove	1	Dead	01	2017-09-01	1
		Main St, Lt Thetford		Diseased /	2018-09-		
Ely	Bill Hunt	No.16	1	Dead	20	2018-08-02	1

	Anna	St		Diseased /	2018-07-		
Ely	Bailey	Catherines	1	Dead	11	2018-07-11	1
Ely	Anna Bailey & Lis Every	Lynn Road 83a/85	1	Natural Disaster	2018-07- 11	2018-07-11	1
Ely	Anna Bailey	The Gallery	1	Diseased / Dead	2017-09- 01	2017-06-22	1
Burwell	Josh Schumann	Causeway	1	Diseased / Dead	2018-11- 19	2018-11-19	1
Snailwell	Josh Schumann	The Street	1	Natural Disaster	2019-05- 11	2019-05-11	1
Sutton	Lorna Dupre	Bury Lane	1	Diseased / Dead	2019-09- 25	2019-09-25	2
Lode	Mathew Shuter	Northfields	1	Removed in Error	2020-01- 27	2020-01-27	
Ely	Anna Bailey & Lis Every	Lynn Road 83a/85	1	Natural Disaster	2020-02- 10	2020-02-10	1
Stow cum Quay / Lode / Swaffham Bulbeck	Mathew Shuter / John Williams	A1303	43	A1303 Safety Scheme	2019-11- 19	2019-11-19	
Dullingham	Mathew Shuter	Brinkley Road	3	Natural Disaster	2020-20- 10	2020-20-10	1
Dullingham	Mathew Shuter	Station Road	2	Natural Disaster	2020-20- 10	2020-20-10	1
Cheveley	Mathew Shuter	Broad Green	5	Natural Disaster	2020-20- 10	2020-20-10	1
Soham	Mark Goldsack	Northfields	1	Natural Disaster	2020-20- 10	2020-20-10	
Snailwell	Josh Schumann	Newmarket Road	1	Natural Disaster	2020-20- 10	2020-20-10	1
Snailwell	Josh Schumann	The Street	1	Natural Disaster	2020-20- 10	2020-20-10	1
Chippenham	Josh Schumann	Chippenham Rd	1	Natural Disaster	2020-20- 10	2020-20-10	1
Cheveley	Mathew Shuter	Ditton Green	1	Natural Disaster	2020-20- 10	2020-20-10	1
			70]			19

Additional Trees

Parish	Cllr name	Location	Number of trees	Replaced Date	Planted Narrative - Which trees are being replaced (Location)
Witchford	Lorna Dupre	plot of land	70	Phased rollout - On-going	70 Trees agreed to be planted following initiative between the Parish Council and CCC to help reduce the deficit of trees that had been lost countywide.
Witchford	Lorna Dupre	plot of land	26	Phased rollout - On-going	26 further trees agreed to be planted following initiative between the Parish Council and CCC to help reduce the deficit of trees that had been lost countywide.
Ely		Ely Bypass Project	2678	Project completed in 2018	Number of trees planted as part of the Ely Bypass Scheme
			2774		

Fenland Tree Works

Total Removed in Current Month	ОСТ	0
Total Planted in Current Month	ОСТ	0

Parish	Cllr name	Location	Number of trees Removed	Reason Removed	Cllr Informed	Parish informed	Number of trees Replaced in Area
		Westmead		Diseased /	2018-02-	2018-02-	
Wisbech	Samantha Hoy	Avenue	1	Dead	20	20	1
March	Janet French	Elliott Road (Avenue Jct with)	1	Diseased / Dead	2018-02- 20	2018-02- 20	1
Wisbech	Simon Tierney	Southwell Rd	1	Natural Disaster	2018-02- 20	2018-02- 20	1
March	Janet French	Elwyndene Road	1	Diseased / Dead	2018-05- 21	2018-10- 23	1
Wisbech	Samantha Hoy	Rochford Walk	1	Diseased / Dead	2019-08- 01	2019-08- 01	1
							3
			5				8

Huntingdon Tree Works

Total Removed in Current Month	ост	0
Total Planted in Current Month	ост	0

Parish	Cllr name	Location	Number of trees Removed	Reason Removed	Cllr Informed	Parish informed	Number of trees Replaced in Area
	Derek	Orchard		Diseased /	2018-03-		
Eaton Ford	Giles	Close	2	Dead	27	2018-10-29	1
	Simon				2018-03-		
Elton	Bywater	Back Lane	1	Subsidence	27	2+C8:G329/10/2018	1
				Diseased /	2018-03-		
Fenstanton	lan Bates	Harrison Way	1	Dead	27	2018-10-29	1
	Graham	Cambridge		Diseased /	2018-03-		
Godmanchester	Wilson	Villas	3	Dead	27	2018-10-29	3
	Mike	Longstaff			2018-03-		
Hartford	Shellens	Way	1	Subsidence	27	2018-10-29	1
Hemingford				Natural	2018-03-		
Grey	lan Bates	The Thorpe	1	Disaster	27	2018-10-29	1
	Graham	Coldhams		Diseased /	2018-03-		
Huntingdon	Wilson	North	1	Dead	27	2018-10-29	1

	Mike			Diseased /	2018-03-		
Huntingdon	Shellens	Norfolk Road	2	Dead	27	2018-10-29	1
	Graham			Diseased /	2018-03-		
Huntingdon	Wilson	Queens Drive	1	Dead	27	2018-10-29	1
	Ryan Fuller						
	& Kevin			Natural	2018-03-		
St Ives	Reynolds	Ramsey Rd	1	Disaster	27	2018-10-29	1
Muton	lan Bates	Banks End	1	Diseased / Dead	2018-03- 27	2018-10-29	1
Wyton		Daliks Eliu	L			2010-10-29	1
Yaxley	Mac McGuire	Windsor Rd	1	Diseased / Dead	2018-03- 27	2018-10-29	1
тахіеу		Windsor Ru	L	Deau		2010-10-29	1
Warboys	Terence Rogers	Mill Green	2	Subsidence	2018-03- 27	2018-10-29	2
warboys	Nogers	Will Green	2			2010-10-23	2
Fenstanton	lan Bates	Little Moor	1	Diseased / Dead	2018-03- 27	2018-10-29	1
renstanton	Mike			Diseased /	2018-03-	2010-10-29	1
Hartford	Shellens	Arundel Rd	1	Dead	2018-03-	2018-10-29	1
	Shehens	Horse			27	2010 10 25	-
	Tom	Common		Diseased /	2018-03-		
Huntingdon	Sanderson	Lane	1	Dead	27	2018-10-29	1
				Diseased /	2018-03-		
St Ives	Ryan Fuller	Chestnut Rd	2	Dead	27	2018-10-29	2
	Simone			Diseased /	2018-03-		
St Neots	Taylor	Cromwell Rd	2	Dead	27	2018-10-29	2
	Mac	London		Natural	2018-03-		
Yaxley	McGuire	Rd/Broadway	1	Disaster	27	2018-10-29	1
Mandan	Mac	Mindae Dal		Culturidanaa	2018-03-	2010 10 20	1
Yaxley	McGuire	Windsor Rd	1	Subsidence	27	2018-10-29	1
Hilton	lan Bates	Graveley Way	1	Diseased / Dead	2018-03- 27	2018-10-29	1
піцоп	Idii Dales	Buckden	L	Deau	21	2010-10-29	1
	Peter	Road O/S		Natural	2018-10-		
Brampton	Downes	Golf Club	1	Disaster	17	2018-10-17	1
	Graham				2018-10-		
Godmanchester	Wilson	O/S School	1	Obstruction	17	2018-10-17	1
	Graham	Claytons Way		Diseased /	2018-10-		
Huntingdon	Wilson	O/S no 13	1	Dead	17	2018-10-17	1
	Adela	Biggin Lane		Natural	2018-10-		
Ramsey	Costello	O/S 29	1	Disaster	17	2018-10-17	1
		Upwood Rd					
	Adela	O/S Clad's		Diseased /	2018-10-	2010 10 17	
Ramsey Heights	Costello Ryan Fuller	Cottage	1	Dead	17	2018-10-17	1
	& Kevin				2018-10-		
St Ives	Reynolds	Ramsey Rd	1	Subsidence	17	2018-10-17	
Hemingford	,	High St O/S		Diseased /	2018-10-	-	
Grey	lan Bates	no 2	1	Dead	17	2018-10-17	
-	Ryan Fuller						
	& Kevin	Michigan			2019-06-		
St Ives	Reynolds	Road	3	Dead	18	2019-06-18	ļ
	Ryan Fuller						
St hue-	& Kevin		4	Cubaidarer	2019-06-	2010.00.10	
St Ives	Reynolds	Acacia Road	1	Subsidence	18	2019-06-18	
Bluntichar	Steve	High St O/S	1	Dood	2019-07-	2010 07 24	
Bluntisham	Criswell	no 2	1	Dead	24	2019-07-24	
Bluntisham	Steve Criswell	Sayers Court	1	Diseased / Dead	2019-07- 24	2010 07 24	
	CIISWEII	Jayers Court	1	Deau		2019-07-24	
Hemingford	lan Bates	Green Close	1	Dead	2020-01- 09	2020-01-09	
Grey	Ian Bates	Green Close	1	Dead	09	2020-01-09	

	lan			Natural	2020-02-		
Brington	Gardener	High Street	1	Disaster	10	2020-02-10	
	Terence			Natural	2020-02-		
Great Stukeley	Rogers	Ermine Street	1	Disaster	10	2020-02-10	
	Adela			Natural	2020-02-		
Bury	Costello	Tunkers Lane	1	Disaster	10	2020-02-10	
	Terence			Natural	2020-02-		
Warboys	Rogers	Ramsey Rd	1	Disaster	10	2020-02-10	
	Ryan Fuller						
	& Kevin			Natural	2020-02-		
St Ives	Reynolds	Harrison Way	1	Disaster	10	2020-02-10	
Hemingford				Natural	2020-02-		
Grey	lan Bates	Marsh Lane	1	Disaster	10	2020-02-10	
	Adela			Natural	2020-02-		
Ramsey	Costello	Wood Lane	1	Disaster	10	2020-02-10	
	Peter			Natural	2020-02-		
Offord Cluny	Downes	New Road	1	Disaster	10	2020-02-10	
	Graham			Natural	2020-02-		
Godmanchester	Wilson	West Street	1	Disaster	10	2020-02-10	
	Steve				2020-08-		
Woodhurst	Criswell	West End	1	Dead	06	2020-08-06	
	Steve	Warboys			2020-09-		
Pidley	Criswell	Road	1	Dead	01	2020-09-01	
			53				31